AGENDA REGULAR DRAINAGE MEETING NOVEMBER 15, 2017

- 1. Open Meeting
- 2. Approve Agenda
- 3. Approve Minutes Of November 8, 2017 Regular Drainage Meeting

Documents:

PREAPPROVED 11-08-2017 DRAINAGE MINUTES.PDF

4. Approve Claims For Payment

Documents:

11-17-2017 DRAINAGE PUBLICATION LIST BY FUND-VENDOR.3298001.PDF

- 5. DD 72 Discuss, With Possible Action, Updates Regarding Project
- 6. DD 22 Approve Engineer's Report And Direct CGA To Prepare Plans And Specifications
- 7. DD 131 Discuss, With Possible Action, Claim For Damages #11

Documents:

CLAIM FOR DAMAGES 11.PDF

8. DD 14 - Discuss, With Possible Action, Updates Regarding Work Order #170

Documents:

DD 14 TILE BLOWOUT.PDF

 DD 23 - Discuss, With Possible Action, Repair Summary For Utility Permit #2017-5 Documents:

HEART OF IA REPAIR SUMMARY UTILITY PERMIT 2017-5.PDF

- 10. Other Business
- 11. Adjourn Meeting

MINUTES REGULAR DRAINAGE MEETING NOVEMBER 8, 2017

Hardin County Board of Supervisors Chairman, Lance Granzow, opened the meeting. Also present were Hardin County Supervisors, Renee McClellan and BJ Hoffman; Resident, Curt Groen; Stephanie and Matt DeChamp with MD Construction; Mike Marquess with Hinshaw Law Firm; Lee Gallentine with Clapsaddle-Garber Associates (CGA); Drainage Clerk, Tina Schlemme.

Hoffman moved, McClellan seconded to approve the agenda as presented. All ayes. Motion carried.

Hoffman moved, McClellan seconded to approve the minutes of the November 1, 2017 regular drainage meeting. All ayes. Motion carried.

DD 72 – Gallentine updated the Trustees that MD Construction will begin working again on Thursday and Friday, but hit sand again yesterday. It was about 15-20 feet of a sand and clay mix. He had requested a price for a sock or fabric and did receive it early in the morning. DeChamps attorney, Marquess, stated there were a couple things they were hoping to get out of the meeting. 1) The way the contract was written if they encountered sand, they were to stop and get permission. This process causes delay which is detrimental for a small company. They would like to find a way to speed up the process. The contract also calls for liquidated damages if they are not done by a specific date which they would like to avoid. 2) DeChamp has incurred unforeseen costs of roughly \$10,000 for rented equipment sitting and additional costs for rock and labor that they would like to see some compensation for. The Trustees agreed they were okay with an extension of time. DeChamp stated he will not install any tile if the ground freezes for quality purposes. The Trustees agreed they should give Gallentine the authority to decide when a sock should be used without asking the Trustees, which should help speed up the process some. Hoffman asked if the first change order for the rock amount will be readdressed. All agreed that attorney, Mike Richards, is researching that item, so a definite answer is not known yet. It was clarified that DeChamp plans on working tomorrow and will have socks on site if available. DeChamp agreed to let Gallentine know by 5:00 if he will be working. Hoffman moved, McClellan seconded to approve the sock installation as found appropriate by CGA and that the drainage district delegates that authority to CGA at the prices of \$3.95/foot for the 15" tile, \$4.63/foot for the 18" tile and \$5.64/foot for the 24" tile. All ayes. Motion carried.

DD 22 – Schlemme presented district maps of the area near the Hoversten annexation issue that shows the boundary is the center of the road. Gallentine stated his offer from a couple years ago to sever the tile still stands. He will more than likely take a small piece out in the middle of the ditch and cap each end. McClellan moved, Hoffman seconded to direct Gallentine to sever the tile on the south side of the road at no expense to the district. All ayes. Motion carried.

DD Big 4 Lat 4 – Hoffman moved, McClellan seconded to approve Work Order Request #195 for a beaver dam in the open ditch and to direct CGA to remediate the beaver dam situation. All ayes. Motion carried.

DD 133 – Hoffman moved, McClellan seconded to approve Work Order Request #196 for a blowout in section 12 of Etna Township and for the area to be televised in both directions from the blowout and for CGA to report back. All ayes. Motion carried.

McClellan moved, Hoffman seconded to direct County Attorney, Rick Dunn, to draft a policy for a 100 foot easement for drainage district open ditches unless otherwise indicated in the drainage district records. If Dunn has any questions, Schlemme is given authority to answer Dunn without notifying the Trustees. All ayes. Motion carried.

Other Business:

DD 102 – McClellan updated that she had spoken with Steve Perry and he is pretty sure his wetland situation will be going through. Joyce Schnormeier is very interested and Arlene Brandt indicated in favor of it. He also stated it won't be done for a couple years. It was discussed that those three landowners are all of the landowners on the main tile. It will just need to be decided at some point how to address the main (install non-perforated tile, uninstall the main and lower it) to provide drainage for all laterals.

DD 22 – Gallentine asked for guidance from CGA on the televising of the old tile near Randy Silvest. They are on site televising but have hit 4 inches of mud and cannot get through. They would like to know if they should check every 50 feet or how to proceed. The Trustees agreed they should go down approximately 1,000 feet and televise back to the muddy area.

DD 8 & 122 – Gallentine updated the Trustees that he received the Nettleton Contractor's Qualification Statement and they will begin working tomorrow.


Hoffman moved, McClellan seconded to adjourn the meeting. All ayes. Motion carried.

| Date – 11/13/17 Time – 12:14:51 | | | age Accounting List by Fund/Vendor | Program - D | A2101 |
|--|-----------------|----------|---------------------------------------|------------------|-------|
| DD 1 Ryken Engineering | Co | DD | 1 | 7235.2 | 0 |
| DD 8 Ryken Engineering | Co | DD | 8 | 947.5 | 0 |
| DD 14 Ryken Engineering | Co | DD | 14 | 3998.3 | 0 |
| DD 22 Clapsaddle-Garber Williams Excavatio | Assoc on LLC | DD DD | 22 22 | 3626.0 2551.6 | |
| DD 25 Ryken Engineering | Co | DD | 25 | 1430.0 | 0 |
| DD 34 Ryken Engineering | Co | DD | 34 | 750.0 | 0 |
| DD 72 Ryken Engineering | Co | DD | 72 | 8757.1 | 0 |
| DD 78 Ryken Engineering | Co | DD | 78 | 11157.5 | 0 |
| DD 86 Ryken Engineering Williams Excavatio | Co on LLC | DD DD | | 4994.7 6484.0 | |
| DD 95 Ryken Engineering | Co | DD | 95 | 429.5 | 0 |
| DD 122 Ryken Engineering | Co | DD | 122 | 906.0 | 0 |
| DD 123 Main Ryken Engineering | Co | DD | 123 Main | 2173.1 | 0 |
| DD 128 Ryken Engineering | Co | DD | 128 | 4337.0 | 0 |
| DD 131 Ryken Engineering | Co | DD | 131 | 6776.6 | 0 |
| DD 136 Ryken Engineering | Co | DD | 136 | 1527.5 | 0 |
| DD 143 Ryken Engineering | Co | DD | 143 | 3195.8 | 0 |
| DD Jt Big 4 Main (H Ryken Engineering | | DD | Jt Big 4 Main (Hardin) | 355.0 | 0 |
| DD Jt H-F 1 Total Ryken Engineering | | DD | Jt H-F 1 Total (Hardin | 488.0 | 0 |

| DD Jt H-F 5-75 (Hardin) Ryken Engineering Co | DD Jt H-F 5-75 (Hardin) | 258.50 |
|---|-------------------------|-----------|
| DD 55 Div 3 Lat 9 Ryken Engineering Co | DD 55 Div 3 Lat 9 | 521.00 |
| DD 55 Div 3 Lat 9C Ryken Engineering Co | DD 55 Div 3 Lat 9C | 27179.60 |
| Grand Total | | 100079.50 |
| End of Report | | |

Drainage Claim for Damages Hardin County

| Claim # | 11 | Distric | t# | 131 | | | 2 | Work C |)rder # 1 | 66 |
|--|-----------------------------|--|-----------|--|---------|------------|----------|---|-----------|----------------|
| Township | Alden | en med for states and state | Section | 9 | Twp_ | 89 | Rge | 21 | Qtr Sec | NW1/4 |
| Parcel Tax IDs | 892109100001 | | | encontant converting a | | | | | | |
| Name | Pat Voge | | | | | | - | | | |
| Address | 1305 Crescent Dr | | | | | | | | | |
| | Iowa Falls IA 50126 | | - | | | | ******** | | | |
| Phone | (515) 689-4752 | | | | | | | | | |
| Email Address | | - | | | | | | **** | | |
| Landowner (if | different) 1/2 Fox Family 1 | rust & 1/2 | Biggs Fan | nily Trust | | | | | | |
| Claim Type | | | | | | | | | | |
| | Crop Damage | | | | | | | | | |
| | Crop Year | -00000000000000000000000000000000000000 | | 2016 | Cro | p Year | | | | 2017 |
| | Type of Crop | | | | Тур | e of Crop | | | | • |
| | # Acres Damaged | | | | # A | cres Dama | ged | a double from the second data of the second data of | | |
| a | Yield Per Acre | | bı | ushels | Yiel | d Per Acre | | | ***** | bushels |
| | Unit Value | \$ | 0.00 /b | ushel | Uni | t Value | | \$ | 0.00 | /bushel |
| | Fence Damage | | | | | | | | | |
| | Outlet Damage | | | | | | | | | |
| | ✓ Other: No direct damag | es, but crop | loss due | to DD til | e being | plugged & | pondir | ng his fiel | d. | |
| Desired Comp | ensation | | | | | | | | | |
| | Monetary Payment | | | | | | | | | |
| | Repair of Damages | | | | | | | | | |
| | Other: | | | | - | | | | | |
| Total Amount | | | | | | | | | | |
| | Crop Damages (Acres X Yiel | d X Unit Val | ue) \$ | | 14 | | \$ | | | |
| | Other Damages (Fence, Out | let, Etc) | \$ | Name and the state of the state | | | | | | |
| | | | | | | | | | | |
| -resonance) a second biological design of the second biologica | | | | | | | | | | |
| Claima | ant Signature | | | | | Date | | | | |
| | | | | | | | | | For O | ffice Use Only |
| Total Amoun | t Approved \$ | | | | | | | | | |
| Approval Sig | nature | | | | | | Date | | | - |
| | | | | | | | | | | |

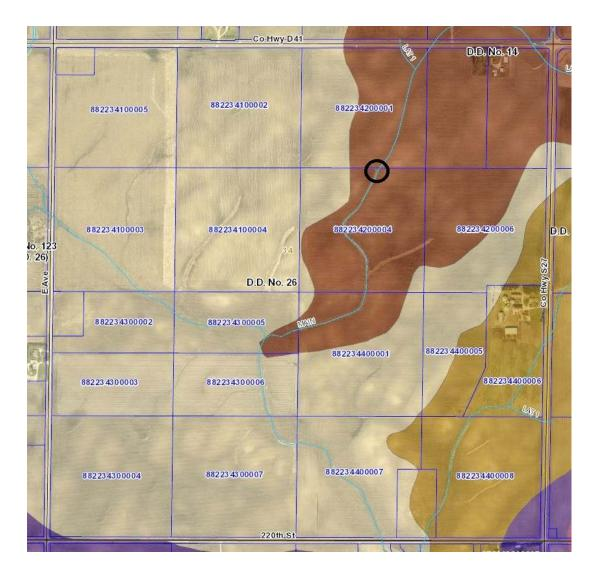


Tina Schlemme

From: Sent: To: Subject: Jim Sweeney <james.v.sweeney@gmail.com> Wednesday, November 08, 2017 1:25 PM Tina Schlemme Tile Blowout

This was missed by whoever came out to fix it last time (they fixed other holes but not this one), and it has now grown big enough to drop the front tire of the side by side. In fenceline approximately 3'-4' in diameter. Access to the blowout should be done by driving through the barnyard, down lane, and then drive up waterway. GPS: 42.394385, -93.392413

Thank you muchly!



Drainage District:

#23

Repair Summary:

- Utility company (Heart of Iowa Communications Cooperative) requested to directional drill fiberoptic cable in the right of way of 180th Street under the existing main tile of Drainage District #23, located in Sections 9 and 16, Township 88 North, Range 19 West.
- Utility Company Crew excavated the existing main tile and found the same to be 10" or 12" VCP tile. Said excavations were in the north and south road ditches of 180th Street.
- Per the directional drill depths provided, the utility company installed fiberoptic cable under traveled surface of 180th street at approximately 10' below the existing main tile (see daily report for survey data).

Contractor Time and Materials (spent while CGA was on-site):

None. All work was done prior to CGA being contacted.

Additional Actions Recommended:

Per item 9 of the permit application, permanent, visible markers or monuments are to be installed where said utility crosses Drainage District facility. These were not installed since utility is under road surface. If District Trustees want them installed, direction should be given as to where they should be installed.





HARDIN COUNTY

HARDIN COUNTY DRAINAGE DISTRICT UTILITY PERMIT APPLICATION

| Applicant: | Heart | of Iowa | Comm | unicati | ons | Coope | rative | 2 | | |
|--|--------------------------|----------------|--------|---------|------|--------|--------|-------|---|------|
| | Compan | y Name | | | | | | | | |
| | 502 N | Main Stre | eet, P | O Box 1 | .30 | | | | | |
| | Address | | | | | | | | | |
| | Unior | í | | IA | | 5025 | 8 | | | |
| | City | | _ | State | | | Zip | | | |
| Applicant Contact: | Jay D | uncan | 12 | | | | (641 |) 486 | - | 2211 |
| | Name | | | - | | | Phone | | | |
| | jduncan@heartofiowa.coop | | | | | | | | | |
| . w | Email | _ | | | | | | | | |
| Utility Type: | Commu | Communications | | | | | | | | |
| Drainage District(s) Cro | ssed: | #23 | | | | | | | | |
| Facilities Crossed (spec | ific tile, op | en ditch): | culve | rt | | | | | | |
| Description of Work: | Bury | fiber op | otic - | see st | akir | ng she | et | | | |
| (Location plan of proposed utility must | | | | ŝ | | | 5 | | | |
| be attached.) | | | | | | | | | | |

Pursuant to Code of Iowa Section 468.186, approval is hereby requested for the right, privilege and authority to construct, operate and maintain utilities on, over, across or beneath established Hardin County Drainage Districts, subject to the attached Requirements for Construction On, Over, Across or Beneath Established Drainage District. Failure to comply with said requirements shall be ground for revocation of the permit by the Hardin County Board of Supervisors.

Applicant Signature


Submit Form and Location Plan To:

7/31/2017 Date

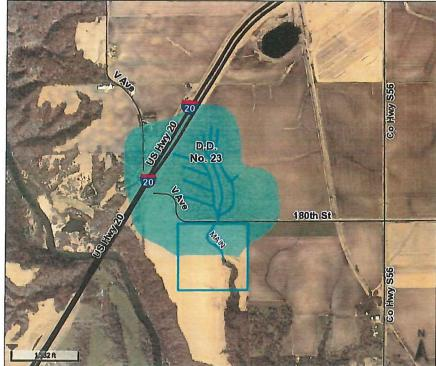
Hardin County Auditor's Office Attn: Drainage Clerk 1215 Edgington Ave, Suite 1 Eldora, IA 50627 Fax (641) 939-8225 drainage@hardincountvia.gov


| | | For Office Use Onl |
|-----------------------|-------|--------------------|
| Application Approval: | | |
| By: | Date: | |
| APPROVED PERMIT #: | | |

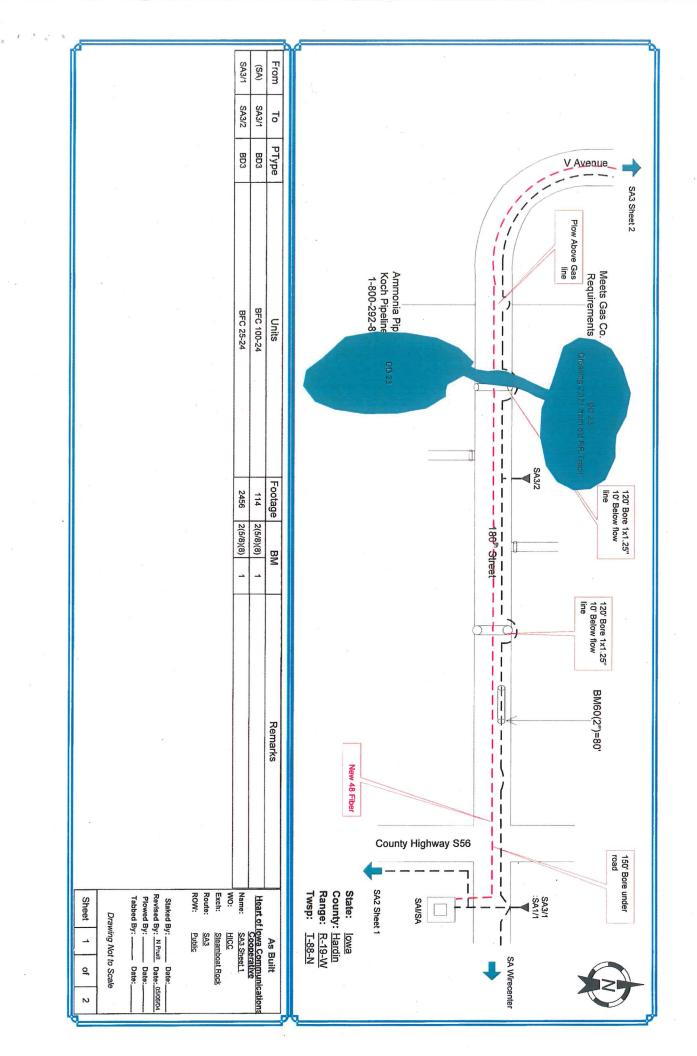
PAGE 1



Beacon[™] Hardin County, IA







| PROJECT NUMBER: GZEY COUNTY, ROUTE, ROAD: DOZZ LOCATION: S. OF CLEMES ON IPOINST DESCRIPTION OF WORK AND MATERIAL USED FOR EACH OPERATION, INCLUDING CONTRACTORS NAME, ITEM NO. AND LOCATION FROM ST. DESCRIPTION OF WORK AND MATERIAL USED FOR EACH OPERATION, INCLUDING CONTRACTORS NAME, ITEM NO. AND LOCATION FROM ST. DESCRIPTION OF WORK AND MATERIAL USED FOR EACH OPERATION, INCLUDING CONTRACTORS NAME, ITEM NO. AND LOCATION FROM ST. ARELOO & CLEAR SILD, STST Town 7003 GPS Churgy Mol. Clear To Born ST. C (D) 23 XING, From From From The Const Compony. Shert Top of 10-16' Churg Time. Back (D) URL THE From TOLD DIE. THE CONST CompoNY. Shert Top of 10-16' Churg Time. Marcus House IN ADO S. Sach of 180 MS. Top of Top of 10-16' Churg Time. Marcus House IN ADO S. Sach of 180 MS. From Top Court From From Top Court From Top Court From From From From From From From From | S |
|---|---|
| DESCRIPTION OF WORK AND MATERIAL USED FOR EACH OPERATION, INCLUDING CONTRACTOR/S NAME, ITEM NO. AND LOCATION PARTY (CLOURY, Very Whong From S. Dewins Coord Argund & Joan Jost Francisco Contraction of the Contract of Party ST & OD 23 XING, FRIDED FIGHT OPTIC CERLU ON SUTE. F.O. CONTRACTOR ST & OD 23 XING, FRIDED FIGHT OPTIC CERLU ON SUTE. F.O. CONTRACTOR ST BOD (E.W.) WHEL JUST REMOVED BY SEEDING COmpany, SHOT Top OF 10°-10°-10° Clay THE IN CHIEFE FON N. AND S. SPEK OF 180 TH ST., Journa TERMENT Top Conver Read on WEST SIDE OF THE AND TOLO ME THE COLE WHEL 19° CLANE FROM TOP CONTRACTOR READ ON WEST SIDE OF THE AND 18.9° COMPANY ST. SIDE OF THE SHOLLO HAVE 10° OF CLEMBERS TRAM & THE TO FROM OF CARLE. | |
| NAME, ITEM NO. AND LOCATION PARTY (CLOURY, VERY WILLING, FROM S. SRYWE CONS. APPRILAD & JOAN S. SAT & ON TOOS OPS CROWN MON. CROWN TO PROVIDE CONST (C. DD 23 XING, FOUND FIGHE OPTIC CROWN AN SITE. F.O. LOCATION MORALE IN CRAVE. ROPO (E. W) WERE JUST REMOVED BY SEEDING COMPANY. SHOT TOP OF 10°-12° CLAY THE IN CITCH FE ON N. AND S. SIDE OF 180 TH ST., FOUND TERMONI FOR FO. COME COMPANY. IN CITCH FE ON N. AND S. SIDE OF 180 TH ST., FOUND TERMONI FOR FO. COME COMPANY. IN CITCH FE ON N. AND S. SIDE OF 180 TH ST., FOUND TERMONI FOR FO. COME COMPANY. IN CITCH FE ON N. AND S. SIDE OF 180 TH ST., FOUND TERMONI FOR FO. COME COMPANY. SHOW UP COME THAN TOLO ME. THE CACE CLASS 19' COME FOR THE COME ROPONIE. SHOW OF CHART AND 18.9' COUNT ON FRAT. SIDE OF THE. SHOW OF CLEARANCE TROM & THE SIDE OF THE. SHOW OF CLEARANCE TROM & THE TO FORCOPTIC CLAUR. | |
| COD 23 XING, FORD FIGHE OPTIC CREW AN SITE. FO. LOCATION MORES IN GRAVEL ROAD (E.W) WREE JUST REMOVED BY SEEDING COMPANY. SHOT TOP OF 10"-TE' CLAY THE AN OLICH E ON N. AND S. SIDE OF 180 TH ST., FOUND FORMAN FOR F.O. CAOLE COMPANY. ACCOUND CHOST PAND TOLD ME THE GADE WAS 19' Church FROM TOP COOKER ROAD ON WEST SIDE OF TWE AND 18.3' CONN THE THE GADE WAS 19' CHURCH FROM TOP COOKER ROAD ON WEST SIDE OF TWE AND 18.3' CONN THE THE TO FIREROPTIC CLARE. SHOLLD HOME 10' OF CLEARABLE FROM & THE TO FIREROPTIC CLARE. | |
| AN CLITCH TE ON N. AND S. SIDE OF 180TH ST., TOWNO FORMAN FOR F.O. CAOLE COMPANY, ASOCO UP ADDI CHART PAND TOLO ME THE CARE WAS 19' CONNIL FROM TOP COALER ROAD ON WEST SIDE OF THE AND 18.9' COUND ONLI FAST SIDE OF THE. SHOLD HAVE 10' OF CLEARANCE FROM & THE TO FREEOPTIC CAREE. | |
| WEST SIDE OF THE AND UB.9 down ON FAST SIDE OF THE. SHOLD HAVE 10' OF CLEMAKE FROM & THE TO FIBEROPTIC CLOUR. #21 FO. LEARNOW - 18.9 11/2.72 = 1093.92 TO CADLE FO. #21 FO. LEARNOW - 18.9 11/2.72 = 1004.97 | |
| SHOW O HAVE 10' OF CLEAR PARE FROM & TWE TO FIBER OPTIC CABLE. #21 F.O. LOCATION - 18.2 11/12.72 = 1093.82 TO CABLE FO. #21 F.O. LOCATION - 18.2 11/12.72 = 1093.82 TO CABLE FO. #21 F.O. LOCATION - 18.2 11/12.72 = 1093.82 TO CABLE FO. #21 F.O. LOCATION - 18.2 11/12.72 = 1093.82 TO CABLE FO. #21 F.O. LOCATION - 18.2 11/12.72 = 1093.82 TO CABLE FO. #21 F.O. LOCATION - 18.2 11/12.72 = 1093.82 TO CABLE FO. #21 F.O. LOCATION - 18.2 11/12.72 = 1093.82 TO CABLE FO. #21 F.O. LOCATION - 18.2 11/12.72 = 1093.82 TO CABLE FO. #22 TO CLEAR PARE INCL. #23 DO CLEAR PARE INCL. | |
| #21 F.O. LOCATION - 18.9 1/12.72 = 1093.92 TO CABUE FO. HX HX TOPTHE 104.72 10 ¹ CLEARPANCE | |
| TEPTILE 1104, 72 10 CLEARPANCE | |
| TOP TILE 1104.72 10 CLEARPANCE | |
| TOP TILE 1104.72 10 CLEARPANCE | |
| Top TILK 1104, 70 10' CLEARTANCE | |
| 10 ¹ CLEARTONILE | |
| 10' CLEARTONICE | |
| | • |
| 0 F.O. LINE EL. 1093,82 | |
| · · · · · · · · · · · · · · · · · · · | |
| | |
| | |
| | |
| · | |
| I Certify that the work described in this report was incorporated into this contract unless otherwise noted. | |
| Observer's Signature: Date Prepared: 10/3/17 | |
| Reviewed by: | |
| Date Reviewed | |

Users\Ryken Standard Forms and Procedures\Company Forms\Construction Engineering Observation Report (1)

÷

.

6784DD23 10-3-17RB

18,3634946.544,5055981.939,1056.747,GPS 7004 19,3624118.728,5039059.710,1104.996,TOP CLAY TILE 20,3624071.436,5039039.130,1104.696,TOP CLAY TILE 21,3624100.256,5039059.260,1112.721,UGFP 18.9DOWN 22,3624100.517,5039029.983,1112.668,UGFP 19.0DOWN 23,3624107.312,5039054.624,1112.246,EOG 24,3624083.196,5039043.020,1112.174,EOG 25,3624074.920,5039039.200,1107.458,TOE 26,3624114.796,5039057.411,1107.917,TOE 7003,3634990.160,5049884.880,1070.810,GPS7003 7003_GNSS,3634990.160,5049884.880,1070.810,Autonomous Setup

÷

£ 1